

# August 2015

## Landgate Business Activity Profile



New Chair of Landgate Board, Caroline de Mori.

#### At a glance

The following table compares current month data previous month and the same time previous year.		Compa	rison
Service/Product description	Aug 2015	Jul 2015	Aug 2014
Total Document Lodgements	28,376	30,525 <b>∠</b> 7.04%	30,068 <b>∠</b> 5.63%
Transfer Document Lodgements	5,927	6,414 <b>∠</b> 7.59%	7,016 <b>½</b> 15.52%
Mortgage Lodgements	7,554	8,395 <b>1</b> 0.02%	8,616 <b>4</b> 12.33%
Searches	138,603	154,413 <b>∠</b> 10.24%	156,893 <b>∠</b> 11.66%
Electronic Advice of Sale Lodgements	5,643	6,599 <b>∠</b> 14.49%	6,184 <b>∠</b> 8.75%
Subdivisional Lots Created	1,634	2,072 <b>∠</b> 21.14%	2,106 <b>2</b> 22.41%
Strata Lots Created	1,247	1,179 <b>7</b> 5.77%	1,245 <b>7</b> 0.16%
New Lots Created	2,881	3,251 <b>∠</b> 11.38%	3,351 <b>4</b> 14.03%
Strata Plan and Survey Strata Plan Lodgements	257	245 7 4.90%	200 <b>7</b> 28.50%

#### **New Chair of Landgate Board**

Landgate has confirmed the appointment by the Minister for Lands, Hon Terry Redman MLA, of Caroline de Mori as Chair of the Landgate Board for a three-year term, which commenced on 1 August 2015.

Ms de Mori is the founder and Chair of the EON Foundation and is currently a member of the University of Western Australia Centre for Regional Development Advisory Council. Ms de Mori previously held the roles of Deputy Chairperson and Director of LandCorp from 2009 to 2015.

In 2013 she received the Local Hero of the Year Award for her work as an indigenous health advocate.

Landgate Chief Executive Mike Bradford said Ms de Mori brings 20 years of executive and commercial experience to Landgate's Board.

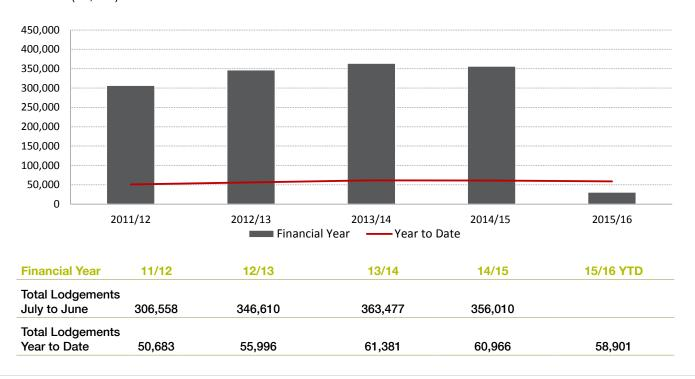
"Ms de Mori's professional career experience in providing strategic communications and consultancy to government and the private sector, as well as her strong leadership skills, will be of great value to Landgate over the next few years," Mr Bradford said.

Landgate is a **statutory authority** and managed by a Board.



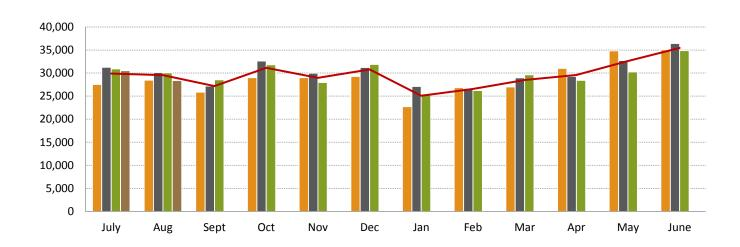
#### **Total Document Lodgements, by Financial Year**

Total document lodgements 2015/16 (58,901) reflect a 3.39% decrease when compared to the same time 2014/15 (60,966).



#### **Total Document Lodgements, by month**

The number of documents lodged in August 2015 (28,376) decreased 7.04% from the previous month (30,525) and decreased 5.63% from August 2014 (30,068).



	July	Aug	Sept	0ct	Nov	Dec	Jan	Feb	Mar	Apr	May	June
12/13	27,515	28,481	25,847	29,007	29,006	29,264	22,732	26,834	26,984	31,041	34,828	35,071
13/14	31,263	30,118	27,174	32,606	29,965	31,201	27,093	26,669	28,956	29,261	32,748	36,423
14/15	30,898	30,068	28,560	31,816	27,949	31,898	25,483	26,213	29,617	28,417	30,239	34,852
15/16	30,525	28,376										
3 Year Avg (12/13 - 14/15)	29,892	29,556	27,194	31,143	28,973	30,788	25,103	26,572	28,519	29,573	32,605	35,449

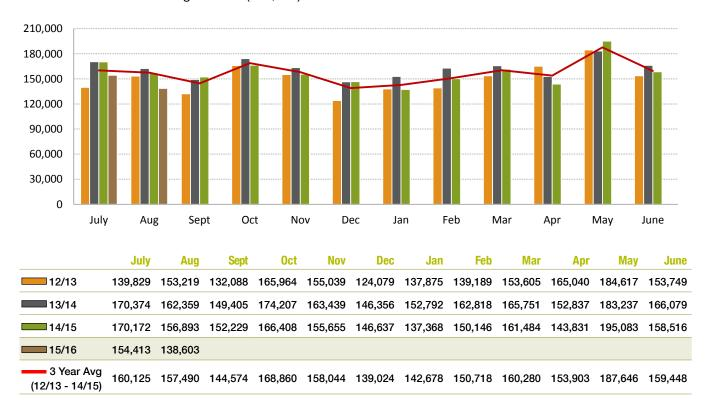
#### **Transfer Lodgements, by month**

Transfer documents lodged in August 2015 (5,927) decreased 7.59% from the previous month (6,414) and decreased 15.52% from August 2014 (7,016). The number of mortgages lodged during August 2015 (7,554) decreased 10.02% from the previous month (8,395) and decreased 12.33% from August 2014 (8,616).



#### Search Activities, by month

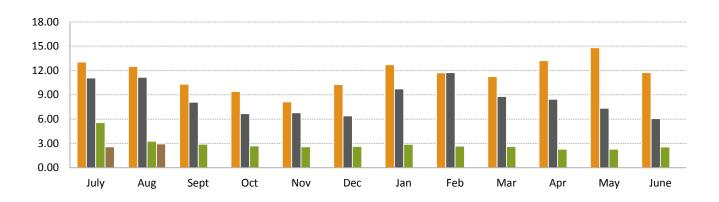
The number of searches for August 2015 (138,603) decreased 10.24% from the previous month (154,413) and decreased 11.66% from August 2014 (156,893).



### Time to register a transaction against a Certificate of Title, by month

Target: 75% of documents within 5.2 days

During August 2015 the average number of days to register a transaction against a Certificate of Title was 2.95 days, a marginal increase compared to the previous month (2.57 days).

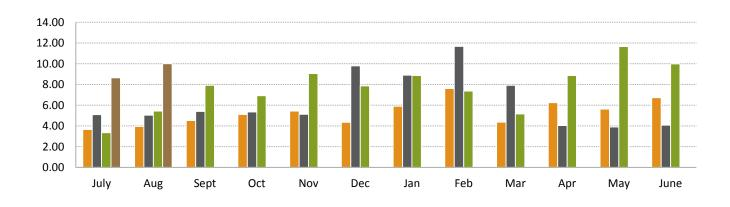


	July	Aug	Sept	0ct	Nov	Dec	Jan	Feb	Mar	Apr	May	June
12/13	13.05	12.50	10.31	9.42	8.13	10.26	12.72	11.72	11.25	13.20	14.82	11.74
13/14	11.08	11.16	8.08	6.68	6.79	6.41	9.73	11.73	8.80	8.45	7.35	6.07
14/15	5.56	3.26	2.90	2.68	2.59	2.62	2.88	2.66	2.61	2.28	2.29	2.55
15/16	2.57	2.95										

### Time to register a Certificate of Title for a large subdivision, by month

Target: 5 days

During August 2015 the average number of days to register a Certificate of Title over large subdivisions was 10 days, an increase compared to the previous month (8.64 days).

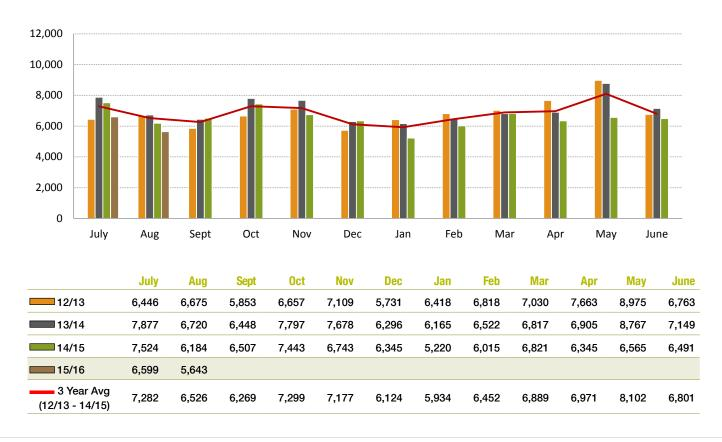


	July	Aug	Sept	Oct	Nov	Dec	Jan	Feb	Mar	Apr	May	June
12/13	3.66	3.95	4.52	5.10	5.44	4.35	5.89	7.60	4.36	6.24	5.63	6.72
13/14	5.08	5.03	5.40	5.35	5.12	9.79	8.90	11.68	7.91	4.04	3.89	4.07
14/15	3.35	5.43	7.91	6.91	9.05	7.86	8.87	7.36	5.15	8.87	11.66	9.98
15/16	8.64*	10.00*										

<sup>\*</sup> Please Note: estimated figure

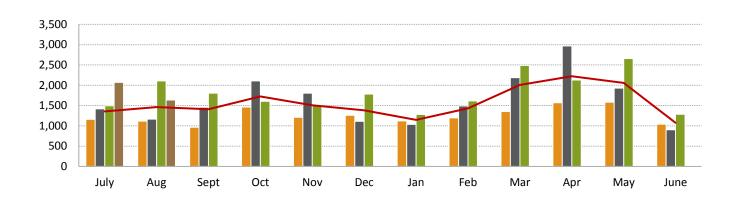
#### Electronic Advice of Sale (EAS) lodgements, by month

A total of 5,643 lodgements were registered during August 2015, a 14.49% decrease from the previous month (6,599) and an 8.75% decrease from August 2014 (6,184).



#### Number of subdivisional lots, by month

There were 171 Freehold Survey Deposited Plans lodged during August 2015 creating 1,634 sub-divisional lots, a 21.14% decrease from the previous month (2,072) and a 22.41% decrease from August 2014 (2,106).



	July	Aug	Sept	0ct	Nov	Dec	Jan	Feb	Mar	Apr	May	June
12/13	1,158	1,115	963	1,460	1,210	1,259	1,121	1,195	1,352	1,567	1,581	1,041
13/14	1,418	1,162	1,459	2,104	1,803	1,110	1,037	1,487	2,186	2,965	1,927	904
14/15	1,493	2,106	1,803	1,602	1,503	1,781	1,281	1,612	2,487	2,128	2,658	1,284
15/16	2,072	1,634										
3 Year Avg (12/13 - 14/15)	1,356	1,462	1,408	1,722	1,505	1,383	1,146	1,431	2,008	2,220	2,055	1,076

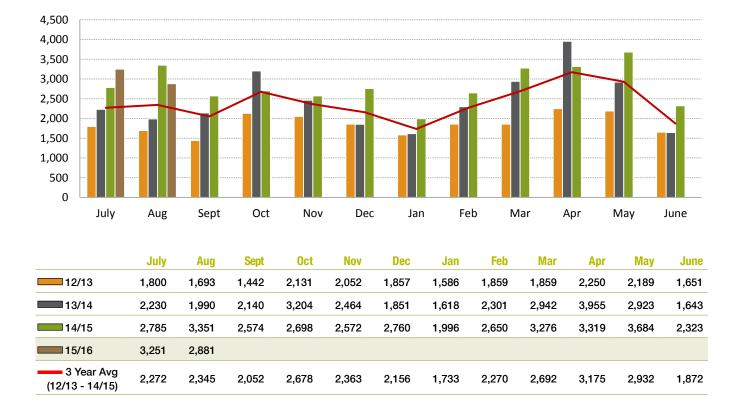
#### **Number of Strata Title Lots, by month**

During August 2015, 257 strata plans were lodged creating 1,247 strata lots, a 5.77% increase from the previous month (1,179) and an 0.16% increase from August 2014 (1,245).



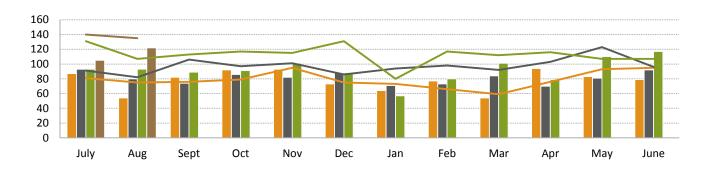
#### **Number of New Lots, by month**

A total of 2,881 new lots were created during August 2015, an 11.38% decrease from the previous month (3,251) and a 14.03% decrease from August 2014 (3,351).



### Strata Plans (SP) and Survey Strata Plans (SSP) lodged, by month

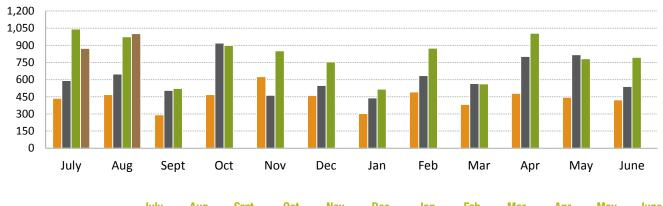
A total of 257 Strata Plans and Survey Strata Plans were lodged in August 2015, a 4.90% increase from the previous month (245) and a 28.50% increase from August 2014 (200).



	July	Aug	Sept	Oct	Nov	Dec	Jan	Feb	Mar	Apr	May	June
12/13 SP	87	54	82	92	93	73	64	77	54	94	83	79
12/13 SSP	81	75	76	79	95	75	73	66	59	76	93	95
13/14 SP	93	80	74	86	82	88	71	73	84	70	81	92
13/14 SSP	91	82	106	97	101	86	94	98	92	103	123	96
14/15 SP	93	93	89	91	101	88	57	80	101	79	110	117
14/15 SSP	131	107	113	117	115	131	80	117	112	116	107	107
15/16 SP	105	122										
15/16 SSP	140	135										

#### Strata Plans (SP) and Survey Strata Plans (SSP) lots created requiring WAPC approval, by month

A total of 1,003 lots were created requiring WAPC approval in August 2015, a 14.89% increase from the previous month (873) and a 2.87% increase from August 2014 (975).

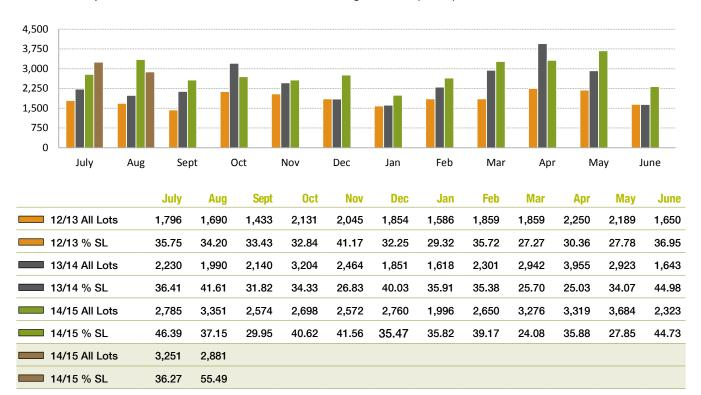


	July	Aug	Sept	0ct	Nov	Dec	Jan	Feb	Mar	Apr	May	June
12/13 WAPC	437	469	292	469	625	461	302	491	382	480	445	423
12/13 WAPC EX	205	109	187	202	217	137	163	173	125	203	163	187
13/14 WAPC	592	649	506	919	463	549	439	635	566	803	817	539
13/14 WAPC EX	220	179	175	181	198	192	142	179	190	187	179	200
14/15 WAPC	1,043	975	522	899	852	755	516	874	562	1,005	783	795
14/15 WAPC EX	249	270	249	197	217	224	199	164	227	186	243	244
15/16 WAPC	873	1,003										
15/16 WAPC EX	306	244										

Note: "Ex" represents Exempt

#### Strata Lots (SL) created as a % of all lots created, by month

Strata lots represented 55.49% of All Lots Created in August 2015 (2,881).



#### **Disclaimer**

To the extent permitted by law, the Western Australian Land Information Authority trading as Landgate will in no way be liable to you or anyone else for any loss, damage or costs however caused (including through negligence) which may be directly or indirectly suffered arising from the use of or reliance on any information or data (including incomplete, out of date, wrong, inaccurate or misleading information or data) whether expressed or implied in the Report.

The information contained in this Report is provided by Landgate in good faith on an "as is" basis. The information is believed to be accurate and current at the date the Report was created. However changes in circumstances may affect the accuracy and completeness of the information. Landgate makes no representation or warranty as to the reliability, accuracy or completeness, merchantability or fitness for purpose of the information contained in this Report. You should not act on the basis of anything contained in this Report without first obtaining specific professional advice. It is not intended to provide the basis for any evaluation, decision or forecasting. You must make your own assessment of it and rely on it wholly at your own risk. Where there is any concern about accuracy and currency of the information in the Report, reference should be made to Landgate for verification.

To the extent permitted by law, all representations, warranties and other terms are excluded and where they cannot be excluded, any liability suffered arising out of use of the Report is limited to resupply.

#### Copyright

You may download and print the Report only for your personal and non-commercial use or use within your organisation for internal purposes, unless you have prior written approval.

Other than for the purposes of and subject to the conditions prescribed under the Copyright Act, you may not, in any form or by any means without Landgate's prior written permission

- a. adapt, reproduce, store, distribute, transmit, print, display, perform, publish or create derivative works from any part of the Report; or
- b. commercialise any information, products or services obtained from any part of the Report.

Requests to use copyright material should be addressed to Landgate, PO Box 2222, Midland WA 6036. Telephone +61 (0)8 92737373 or email: customerservice@landgate.wa.gov.au.

Any authorised reproduction however altered, reformatted or redisplayed must acknowledge the source of the information and that Landgate is the owner of copyright.