





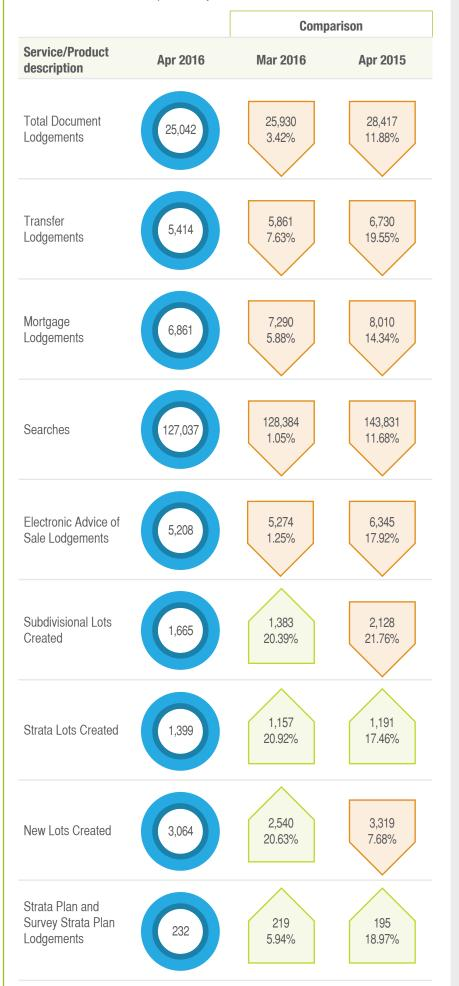
Business Activity Profile

April 2016

landgate.wa.gov.au

At a glance

The following table compares current month data with the previous month and the same time previous year.





SPUR open for business!

Landgate's new location data hub, SPUR, is open for business after an official launch by Lands Minister Terry Redman on 5 April. Attendees included VIPs from technology based businesses, start-up companies, the location industry and government.

SPUR combines a selection of Landgate services to support these groups by providing access to a range of resources and networking opportunities to foster the innovation of new location-based technologies and industries.

General Manager SPUR Jodi Cant said eligible people and organisations could apply for developer licences which will enable them to explore government location data including information relating to property, roads, imagery and geography at an introductory rate.

"Our message is - if you have an idea to develop a new product or service involving location data - come and talk to us" Ms Cant said.

Since the launch, the SPUR team has been in discussions with several potential new customers who have done just that.

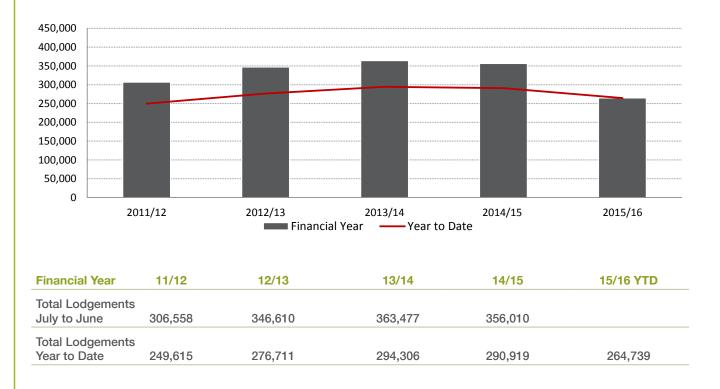
"We've had a number of organisations approaching us which is exciting. There are lots of new opportunities on the horizon."

Ms Cant said there would also be opportunities to network at SPUR 'hack-style' events where people will be encouraged to collaborate to solve industry and government challenges using location data.

Visit the **SPUR website** to learn more.

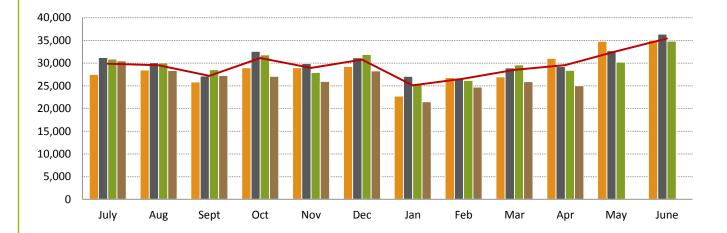
Total Document Lodgements, by financial year

Total document lodgements 2015/16 year to date (264,739) reflect a 9.00% decrease when compared to the same time 2014/15 (290,919).



Total Document Lodgements, by month

The number of documents lodged in April 2016 (25,042) decreased 3.42% from the previous month (25,930) and decreased 11.88% from April 2015 (28,417).



| | July | Aug | Sept | Oct | Nov | Dec | Jan | Feb | Mar | Apr | Мау | June |
|-------------------------------|--------|--------|--------|--------|--------|--------|--------|--------|--------|--------|--------|--------|
| 12/13 | 27,515 | 28,481 | 25,847 | 29,007 | 29,006 | 29,264 | 22,732 | 26,834 | 26,984 | 31,041 | 34,828 | 35,071 |
| 13/14 | 31,263 | 30,118 | 27,174 | 32,606 | 29,965 | 31,201 | 27,093 | 26,669 | 28,956 | 29,261 | 32,748 | 36,423 |
| 14/15 | 30,898 | 30,068 | 28,560 | 31,816 | 27,949 | 31,898 | 25,483 | 26,213 | 29,617 | 28,417 | 30,239 | 34,852 |
| 15/16 | 30,525 | 28,376 | 27,270 | 27,105 | 25,982 | 28,291 | 21,495 | 24,723 | 25,930 | 25,042 | | |
| 3 Year Avg (12/13 - 14/15) | 29,892 | 29,556 | 27,194 | 31,143 | 28,973 | 30,788 | 25,103 | 26,572 | 28,519 | 29,573 | 32,605 | 35,449 |

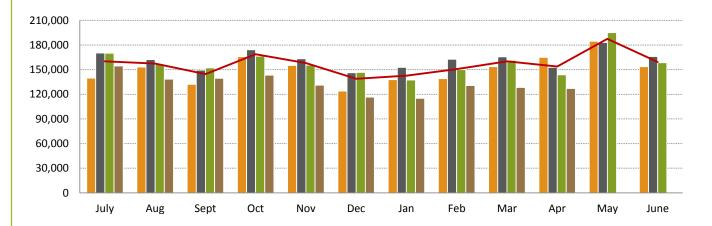
Transfer Lodgements, by month

Transfer documents lodged in April 2016 (5,414) decreased 7.63% from the previous month (5,861) and decreased 19.55% from April 2015 (6,730). The number of mortgages lodged during April 2016 (6,861) decreased 5.88% from the previous month (7,290) and decreased 14.34% from April 2015 (8,010).



Search Activities, by month

The number of searches for April 2016 (127,037) decreased 1.05% from the previous month (128,384) and decreased 11.68% from April 2015 (143,831).

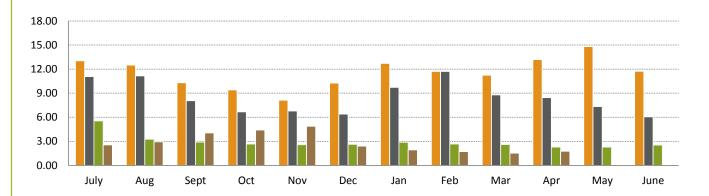


| | July | Aug | Sept | Oct | Nov | Dec | Jan | Feb | Mar | Apr | Мау | June |
|-------------------------------|---------|---------|---------|---------|---------|---------|---------|---------|---------|---------|---------|---------|
| 12/13 | 139,829 | 153,219 | 132,088 | 165,964 | 155,039 | 124,079 | 137,875 | 139,189 | 153,605 | 165,040 | 184,617 | 153,749 |
| 13/14 | 170,374 | 162,359 | 149,405 | 174,207 | 163,439 | 146,356 | 152,792 | 162,818 | 165,751 | 152,837 | 183,237 | 166,079 |
| 14/15 | 170,172 | 156,893 | 152,229 | 166,408 | 155,655 | 146,637 | 137,368 | 150,146 | 161,484 | 143,831 | 195,083 | 158,516 |
| 15/16 | 154,413 | 138,603 | 139,497 | 143,355 | 131,093 | 116,599 | 115,180 | 130,809 | 128,384 | 127,037 | | |
| 3 Year Avg (12/13 - 14/15) | 160,125 | 157,490 | 144,574 | 168,860 | 158,044 | 139,024 | 142,678 | 150,718 | 160,280 | 153,903 | 187,646 | 159,448 |

Time to register a transaction against a Certificate of Title, by month

Target: 75% of documents within 5.2 days

During April 2016 the average number of days to register a transaction against a Certificate of Title was 1.78 days, a marginal increase compared to the previous month (1.53 days).

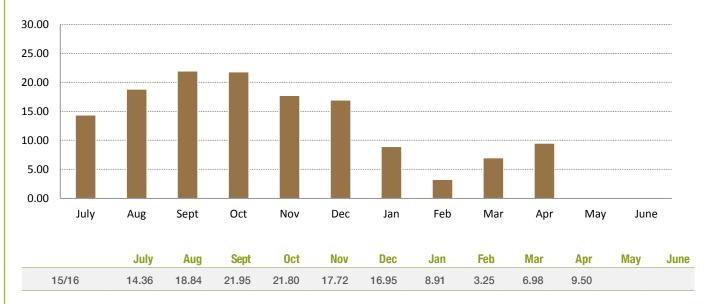


| | July | Aug | Sept | Oct | Nov | Dec | Jan | Feb | Mar | Apr | Мау | June |
|-------|-------|-------|-------|------|------|-------|-------|-------|-------|-------|-------|-------|
| 12/13 | 13.05 | 12.50 | 10.31 | 9.42 | 8.13 | 10.26 | 12.72 | 11.72 | 11.25 | 13.20 | 14.82 | 11.74 |
| 13/14 | 11.08 | 11.16 | 8.08 | 6.68 | 6.79 | 6.41 | 9.73 | 11.73 | 8.80 | 8.45 | 7.35 | 6.07 |
| 14/15 | 5.56 | 3.26 | 2.90 | 2.68 | 2.59 | 2.62 | 2.88 | 2.66 | 2.61 | 2.28 | 2.29 | 2.55 |
| 15/16 | 2.57 | 2.95 | 4.06 | 4.41 | 4.90 | 2.41 | 1.95 | 1.74 | 1.53 | 1.78 | | |

Time to register a Certificate of Title for a large subdivision, by month

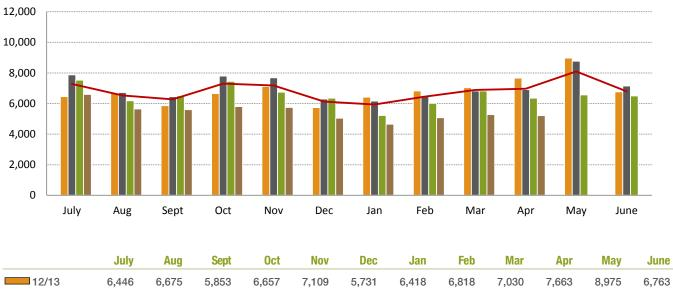
Target: 10 days

During April 2016 the average number of days to register a Certificate of Title for subdivisions was 9.50 days, an increase compared to the previous month (6.98 days).



Electronic Advice of Sale (EAS) lodgements, by month

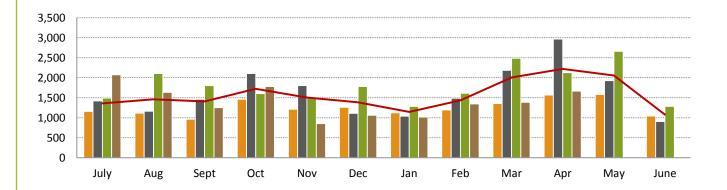
A total of 5,208 lodgements were registered during April 2016, a 1.25% decrease from the previous month (5,274) and a 17.92% decrease from April 2015 (6,345).



| 12/13 | 6,446 | 6,675 | 5,853 | 6,657 | 7,109 | 5,731 | 6,418 | 6,818 | 7,030 | 7,663 | 8,975 | 6,763 |
|-------------------------------|-------|-------|-------|-------|-------|-------|-------|-------|-------|-------|-------|-------|
| 13/14 | 7,877 | 6,720 | 6,448 | 7,797 | 7,678 | 6,296 | 6,165 | 6,522 | 6,817 | 6,905 | 8,767 | 7,149 |
| 14/15 | 7,524 | 6,184 | 6,507 | 7,443 | 6,743 | 6,345 | 5,220 | 6,015 | 6,821 | 6,345 | 6,565 | 6,491 |
| 15/16 | 6,599 | 5,643 | 5,602 | 5,799 | 5,743 | 5,045 | 4,649 | 5,078 | 5,274 | 5,208 | | |
| 3 Year Avg (12/13 - 14/15) | 7,282 | 6,526 | 6,269 | 7,299 | 7,177 | 6,124 | 5,934 | 6,452 | 6,889 | 6,971 | 8,102 | 6,801 |

Number of subdivisional lots, by month

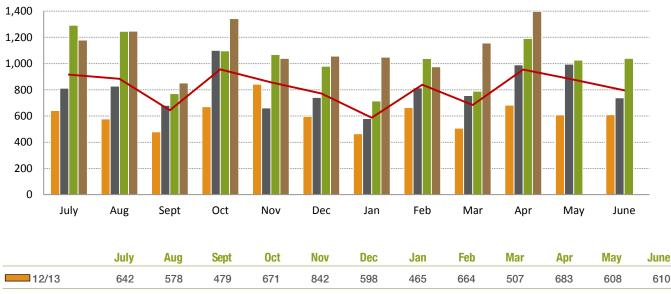
During April 2016, 1,665 sub-divisional lots were created, a 20.39% increase from the previous month (1,383) and a 21.76% decrease from April 2015 (2,128).



| | July | Aug | Sept | Oct | Nov | Dec | Jan | Feb | Mar | Apr | Мау | June |
|-------------------------------|-------|-------|-------|-------|-------|-------|-------|-------|-------|-------|-------|-------|
| 12/13 | 1,158 | 1,115 | 963 | 1,460 | 1,210 | 1,259 | 1,121 | 1,195 | 1,352 | 1,567 | 1,581 | 1,041 |
| 13/14 | 1,418 | 1,162 | 1,459 | 2,104 | 1,803 | 1,110 | 1,037 | 1,487 | 2,186 | 2,965 | 1,927 | 904 |
| 14/15 | 1,493 | 2,106 | 1,803 | 1,602 | 1,503 | 1,781 | 1,281 | 1,612 | 2,487 | 2,128 | 2,658 | 1,284 |
| 15/16 | 2,072 | 1,634 | 1,252 | 1,781 | 851 | 1,061 | 1,014 | 1,343 | 1,383 | 1,665 | | |
| 3 Year Avg (12/13 - 14/15) | 1,356 | 1,462 | 1,408 | 1,722 | 1,505 | 1,383 | 1,146 | 1,431 | 2,008 | 2,220 | 2,055 | 1,076 |

Number of Strata Title Lots, by month

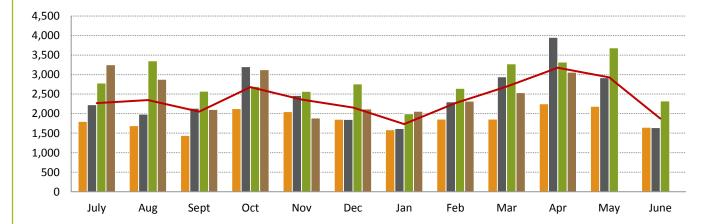
During April 2016, 232 strata plans were lodged creating 1,399 strata lots, a 20.92% increase from the previous month (1,157) and a 17.46% increase from April 2015 (1,191).



| 12/13 | 042 | 5/6 | 479 | 071 | 042 | 596 | 400 | 004 | 507 | 003 | 606 | 610 |
|-------------------------------|-------|-------|-----|-------|-------|-------|-------|-------|-------|-------|-------|-------|
| 13/14 | 812 | 828 | 681 | 1,100 | 661 | 741 | 581 | 814 | 756 | 990 | 996 | 739 |
| 14/15 | 1,292 | 1,245 | 771 | 1,096 | 1,069 | 979 | 715 | 1,038 | 789 | 1,191 | 1,026 | 1,039 |
| 15/16 | 1,179 | 1,247 | 852 | 1,343 | 1,039 | 1,057 | 1,049 | 976 | 1,157 | 1,399 | | |
| 3 Year Avg (12/13 - 14/15) | 915 | 884 | 644 | 956 | 857 | 773 | 587 | 839 | 684 | 955 | 877 | 796 |

Number of New Lots, by month

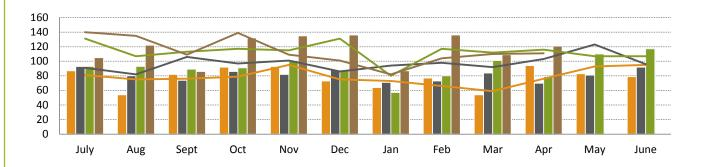
A total of 3,064 new lots were created during April 2016, a 20.63% increase from the previous month (2,540) and a 7.68% decrease from April 2015 (3,319).



| | July | Aug | Sept | Oct | Nov | Dec | Jan | Feb | Mar | Apr | May | June |
|-------------------------------|-------|-------|-------|-------|-------|-------|-------|-------|-------|-------|-------|-------|
| 12/13 | 1,800 | 1,693 | 1,442 | 2,131 | 2,052 | 1,857 | 1,586 | 1,859 | 1,859 | 2,250 | 2,189 | 1,651 |
| 13/14 | 2,230 | 1,990 | 2,140 | 3,204 | 2,464 | 1,851 | 1,618 | 2,301 | 2,942 | 3,955 | 2,923 | 1,643 |
| 14/15 | 2,785 | 3,351 | 2,574 | 2,698 | 2,572 | 2,760 | 1,996 | 2,650 | 3,276 | 3,319 | 3,684 | 2,323 |
| 15/16 | 3,251 | 2,881 | 2,104 | 3,124 | 1,890 | 2,118 | 2,063 | 2,319 | 2,540 | 3,064 | | |
| 3 Year Avg (12/13 - 14/15) | 2,272 | 2,345 | 2,052 | 2,678 | 2,363 | 2,156 | 1,733 | 2,270 | 2,692 | 3,175 | 2,932 | 1,872 |

Strata Plans (SP) and Survey Strata Plans (SSP) lodged, by month

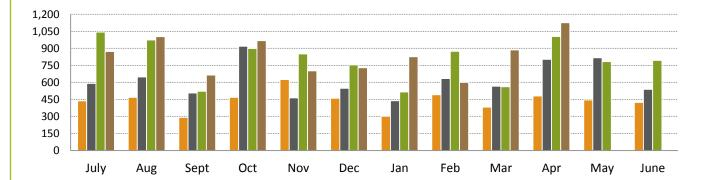
A total of 232 Strata Plans and Survey Strata Plans were lodged in April 2016, a 5.94% increase from the previous month (219) and an 18.97% increase from April 2015 (195).



| | July | Aug | Sept | Oct | Nov | Dec | Jan | Feb | Mar | Apr | May | June |
|-----------|------|-----|------|-----|-----|-----|-----|-----|-----|-----|-----|------|
| 12/13 SP | 87 | 54 | 82 | 92 | 93 | 73 | 64 | 77 | 54 | 94 | 83 | 79 |
| 12/13 SSP | 81 | 75 | 76 | 79 | 95 | 75 | 73 | 66 | 59 | 76 | 93 | 95 |
| 13/14 SP | 93 | 80 | 74 | 86 | 82 | 88 | 71 | 73 | 84 | 70 | 81 | 92 |
| 13/14 SSP | 91 | 82 | 106 | 97 | 101 | 86 | 94 | 98 | 92 | 103 | 123 | 96 |
| 14/15 SP | 93 | 93 | 89 | 91 | 101 | 88 | 57 | 80 | 101 | 79 | 110 | 117 |
| 14/15 SSP | 131 | 107 | 113 | 117 | 115 | 131 | 80 | 117 | 112 | 116 | 107 | 107 |
| 15/16 SP | 105 | 122 | 86 | 132 | 135 | 136 | 87 | 136 | 109 | 121 | | |
| 15/16 SSP | 140 | 135 | 109 | 139 | 109 | 101 | 82 | 104 | 110 | 111 | | |

Strata Plans (SP) and Survey Strata Plans (SSP) lots created requiring WAPC approval, by month

A total of 1,127 lots were created requiring WAPC approval in April 2016, a 27.20% increase from the previous month (886) and a 12.14% increase from April 2015 (1,005).



| | July | Aug | Sept | Oct | Nov | Dec | Jan | Feb | Mar | Apr | May | June |
|---------------|-------|-------|------|-----|-----|-----|-----|-----|-----|-------|-----|------|
| 12/13 WAPC | 437 | 469 | 292 | 469 | 625 | 461 | 302 | 491 | 382 | 480 | 445 | 423 |
| 12/13 WAPC EX | 205 | 109 | 187 | 202 | 217 | 137 | 163 | 173 | 125 | 203 | 163 | 187 |
| 13/14 WAPC | 592 | 649 | 506 | 919 | 463 | 549 | 439 | 635 | 566 | 803 | 817 | 539 |
| 13/14 WAPC EX | 220 | 179 | 175 | 181 | 198 | 192 | 142 | 179 | 190 | 187 | 179 | 200 |
| 14/15 WAPC | 1,043 | 975 | 522 | 899 | 852 | 755 | 516 | 874 | 562 | 1,005 | 783 | 795 |
| 14/15 WAPC EX | 249 | 270 | 249 | 197 | 217 | 224 | 199 | 164 | 227 | 186 | 243 | 244 |
| 15/16 WAPC | 873 | 1,003 | 665 | 968 | 702 | 729 | 826 | 600 | 886 | 1,127 | | |
| 15/16 WAPC EX | 306 | 244 | 187 | 375 | 337 | 328 | 223 | 376 | 271 | 272 | | |

Note: "Ex" represents Exempt

Strata Lots (SL) created as a % of all lots created, by month

A total of 3,064 lots were created in April 2016, of which 45.66% (1,399) were strata lots, an increase from the previous month (1,157) and an increase compared to the same time previous year (1,191).



Disclaimer

To the extent permitted by law, the Western Australian Land Information Authority trading as Landgate will in no way be liable to you or anyone else for any loss, damage or costs however caused (including through negligence) which may be directly or indirectly suffered arising from the use of or reliance on any information or data (including incomplete, out of date, wrong, inaccurate or misleading information or data) whether expressed or implied in the Report.

The information contained in this Report is provided by Landgate in good faith on an "as is" basis. The information is believed to be accurate and current at the date the Report was created. However changes in circumstances may affect the accuracy and completeness of the information. Landgate makes no representation or warranty as to the reliability, accuracy or completeness, merchantability or fitness for purpose of the information contained in this Report. You should not act on the basis of anything contained in this Report without first obtaining specific professional advice. It is not intended to provide the basis for any evaluation, decision or forecasting. You must make your own assessment of it and rely on it wholly at your own risk. Where there is any concern about accuracy and currency of the information in the Report, reference should be made to Landgate for verification.

To the extent permitted by law, all representations, warranties and other terms are excluded and where they cannot be excluded, any liability suffered arising out of use of the Report is limited to resupply.

Copyright

You may download and print the Report only for your personal and non-commercial use or use within your organisation for internal purposes, unless you have prior written approval.

Other than for the purposes of and subject to the conditions prescribed under the Copyright Act, you may not, in any form or by any means without Landgate's prior written permission

- a. adapt, reproduce, store, distribute, transmit, print, display, perform, publish or create derivative works from any part of the Report; or
- b. commercialise any information, products or services obtained from any part of the Report.

Requests to use copyright material should be addressed to Landgate, PO Box 2222, Midland WA 6036. Telephone +61 (0)8 9273 7373 or email: customerservice@landgate.wa.gov.au.

Any authorised reproduction however altered, reformatted or redisplayed must acknowledge the source of the information and that Landgate is the owner of copyright.